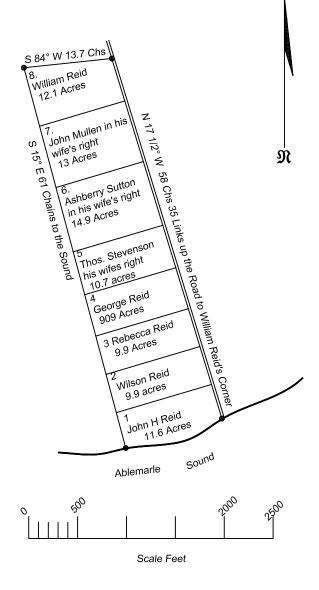
This Platt represents Ninety—two Acres of Land (88.1 acres as drawn) lying in Durants Neck on the Yound, formerly Belonging to Tulley Reid decd. Now divided among his lawful Heirs as here described

Surveyed August the 1th 1805
By Benjm Albertson P.C.Y.

Laid down by a Scale of 10 Chs to an Inch

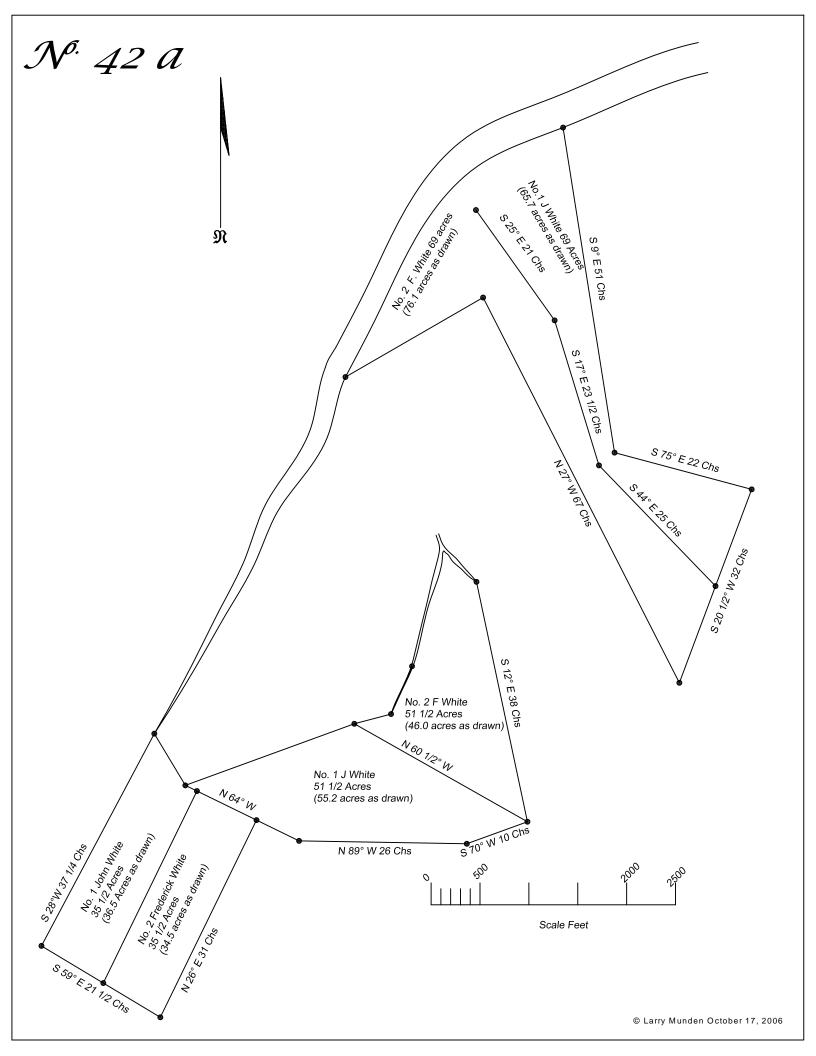
The Division Lines in this Platt run f 73 1/2° W from the Road

Leven Cator & Ch. Bearers William Humphries



Registered in the Registers Office of Perqs County the 3rd day of January 1817

Test Gabl White, Regr.



No. 426

State of N°. Carolina} August Term 1816. Eri Barrow William Bagley Theophilious Barrow Perq^s County Court } Thomas Ward and William Blount Esq^r with a Surveyor was appointed to divide the Land Belonging to the Estate of Charles White dec^d among his legal Representatives agreeable to Law & make report thereof to next term.

Test John Wood clk.

Perquimans County. Pursuant to an order of Court hereunto annexed we the Subscribers have met & Examined the Lands belonging to the heirs of Charles White dec^d and have proceeded to divide it as above Stated. The Plantation whereon the widow now Lives Lott N°. 1 the lower part 69 Acres to John White Lott N°. The upper part Frederick White 69 Acres one other tract lying back in the Pocoson Lott N°. 1 to John White 35½ Acres Lott N°. 2 the other part 35½ Acres to Frederick White as laid down in the foregoing Platt one other tract lying adjoining James Jackson's heirs containing by Estimation one hundred and three Acres Lott N°. 1 to John White 51½ Acres Lott M°. 2 to Frederick 51½ Acres as Laid down in the afores^d Platt all which we submit to Court. Given under our ands and seals this 2nd day of November 1816.

Surveyed &c the 2nd day of Nov^r 1816

Eri Barrow (Seal) W^m Bagley (Seal) Theop^s Barrow (Seal) Will Blount (Seal)

By Thomas Long

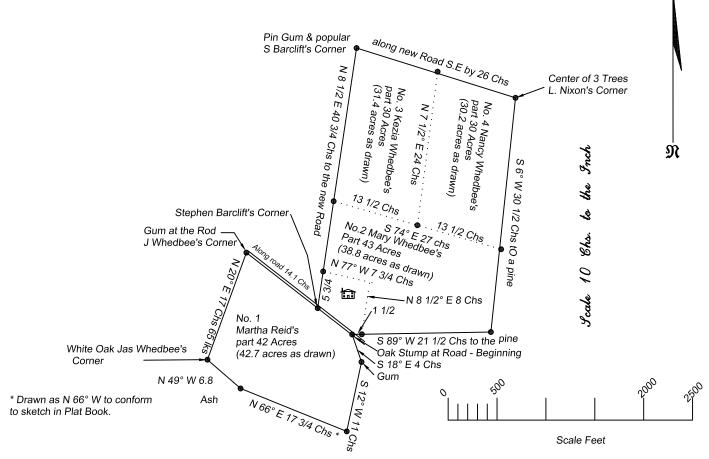
State of N°. Carolina} Nov^r Term 1816. This Division of Land was retuned in open Court & Perg^s County Court } ordered to be Registered.

Test John Wood clk.

Registered the 3rd day of January A.D. 1817 Test Gab^l White Reg^r

© Larry Munden October 17, 2006

Nº. 43



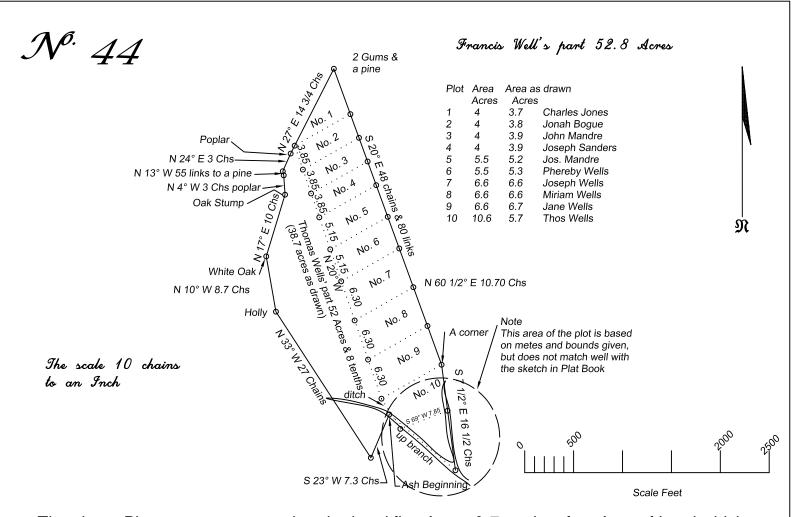
State of N°, Carolina } Nov^r Term A.D. 1816 John Miller, Nathan Turner, John Clayton, Myles Perq^s County Court } Turner and Richard Leigh with Gabriel White Esq^r Surveyor was appointed to Divide the Lands of Thomas Whedbee dec^d amongst his legal representatives agreeable to his Will and make report to next Term.

Test John Wood Clk

The above plan(or Figure) represents 144 Acres of Land lying in Perq^s County, on the N. E. side of Perq^s River, being the Plantation whereon Thomas Whedbee formerly dwelt, Surveyed &c the 29th day of January 1817 by Gab^I White, S.

Pursuant to an Order of Court hereunto Annexed, we the Subscribers (after Qualification) have divided the above Lands, agreeable to the Will of Tho^s Whedbee Sen^r dec^d among his Legatees (as mentions in said Will) as above represented. Given under our hands and Seals this 29th day of January 1817.

R Leigh (seal)
John Miller (seal)
Myles Turner (seal)
Nathan Turner (seal)
John Clayton (seal)



The above Plann represents one hundred and five Acres & 7 tenths of an Acre of Land which belonged to the Estate of Joseph Wells dec^d lying at the head of poplar branch on the Westerly side of Sutton Creek in Perquimans County which Pursuant to the annexed Order of Court we the Subscribers after viewing the Premises have proceeded to Equally divide between Francis Wells and Thomas Wells agreeable to his will and also the divide Francis Wells dec^d part among the heirs agreeable to Law , as above described. Given under our hands the 23rd of the 1st (alias January) 1818

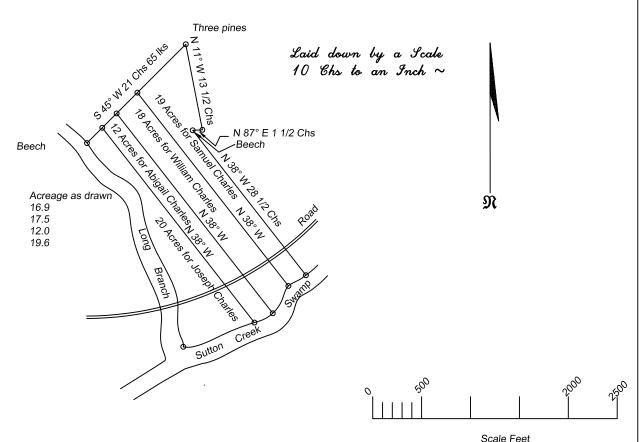
Benj^m Albertson Surv^r

Gab^I White Joseph Albertson Thomas Haskit William Haskit

Perq^s County Court } This Division of Land was returned in open Court and Ordered to be February Term 1818 } Registered

Test John Wood clk

Registered the 4th day of May 1818 Test Gab^I White Reg^r $\mathcal{N}^{o.}$ 45



State of N°. Carolina } February Term A. D. 1817 William Haskitt Anthony Haskitt John Haskitt Perq^s County Court } of John Joseph Albertson John Cosand or any four of them with Benjamin Albertson Surveyor was appointed to divide the Lands of Benjamin Charles dec^d among his legal representatives agreeable to Law and make report of their proceedings to Court.

Test John Wood clk

The above plan represents Sixty Nine Acres of Land lying on the Northwest side of Sutton's Creek belonging to the Estate of Benjamin Charles dec^d And Pursuant to the annexed order of Court we the subscribers have viewed the premises and proceeded to divide it as above represented. Given under our hands the 15th day of the 10 Mo. (October) 1817

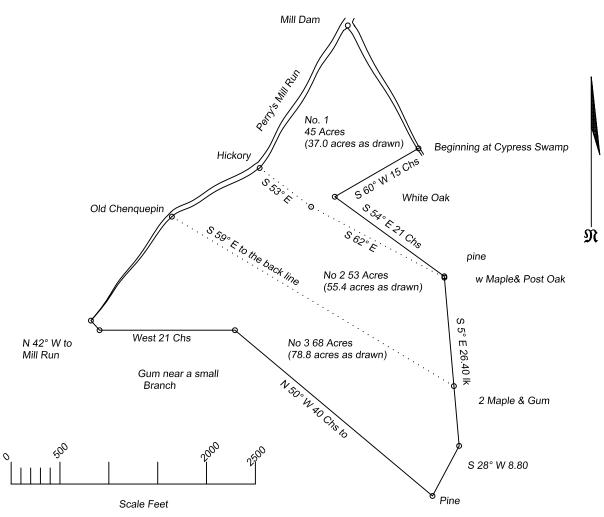
Benjⁿ Albertson Serv^r

William Haskitt Anthony Haskitt John Haskitt of John John Cosand

Perq^s County Court } This Division of Land was returned in open Court & ordered to be Feby Term 1818 } Registered.

Test John Wood clk

Registered the 4th day of March A.D. 1818 Test Gab^I White Reg^r Nº. 46



State of N°. Carolina } August Term A.D. 1815 Rueben Perry Isaac Jacob Lamb & Joseph Perq^s County Court } Elliott or any four of them with Thomas Long Surveyor was appointed to divide the Land belonging to the Estate of Pritlow Elliott dec^d amongst his legal representative agreeable to Law and make report of their proceedings to the Next Court. ~

Test John Wood clk.

Perq^s County, Pursuant to an Order of Court hereunto annexed we the subscribers have met & after being duly qualified and viewing the Land belonging to the estate of Pritlow Elliott dec'^d have proceeded to lay it off among his legal representative in the following manner (viz) To Demsey Harrell in right of his wife Leah Lot N°. 1 45 Acres. To Milly Elliott Lot N°. 2 – 53 Acres. To Penina Elliott Lot N° 3 68 Acres all which we Submit to Court. Given under our hands and Seals this 19^{th} day of Nov^r 1817

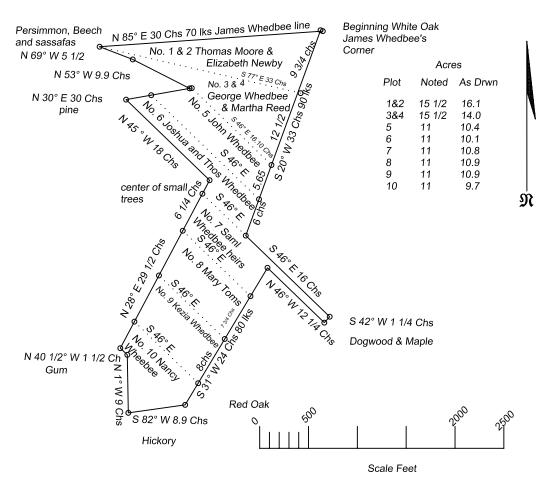
Surveyed the 19th day of Nov^r 1817 by Tho^s Long Surv^r

Elisha Perry }
Caleb Chappel }

Perq^s County Court } This Division of land was returned Feby Term 1818 } in Open Court and ordered to be Registered.

Reubin Perry(seal)
Caleb Elliott(seal)
Jacob Lamb(seal)
his
Joseph X Elliott(seal)
mark

Registered the 4th day of May AD. 1818 Test Gab^I White Reg^r Nº. 47



Perq^s County Court} Gabriel White & William Jones Esq^{rs} John Miller and Mathias Weeks was Feby Term 1818 } appointed to Divide the Lands of Edward Whedbee dec^d amongst his legal representative agreeable to his Fathers Will and make report of their proceedings to next Term.

Test John Wood clk

Pursuant to an order of Court hereunto annexed we the Subscribers have divided the Lands belonging to the Estate of Edward Whedbee dec^d among his legal representative in the following manner ~ In witness whereof we have hereunto set our hands and Seals the 21st day of March 1818~

Gab^I White (Seal) William Jones (Seal) John Miller (Seal)

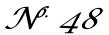
Delineated by Gab^I White the 21st day of March 1818 Gab^I White S.

Perq^s County Court} This Division of Land was returned in open court and Ordered to be Nov^r Term 1818 } Registered.

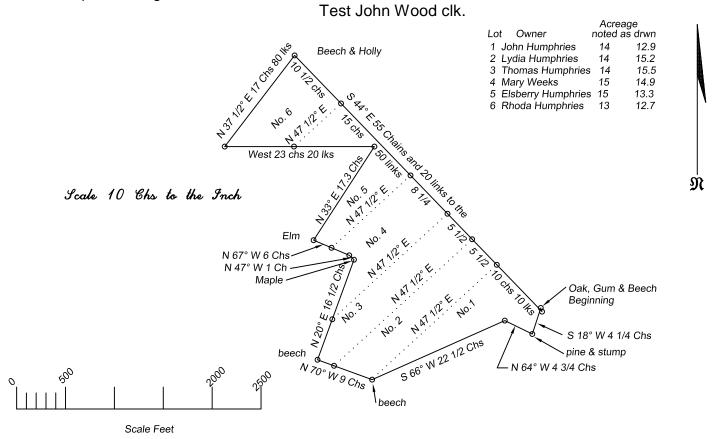
Test John Wood Clk

Registered the 29th day of January AD. 1818

Test Gab^I White Reg^r



Perq^s County Court} William Reed Esq^r James Mullen Edmund Blount & George Whedbee with May Term 1818 } Gabriel White Surveyor was appointed to divide the Lands belonging to the Estate of Tulle Layden dec^d amongst his legal representative agreeable to Law and make report of their proceedings to Court.



Surveyed & delimitated the 18th date of November AD 1818 By Gab^I White S

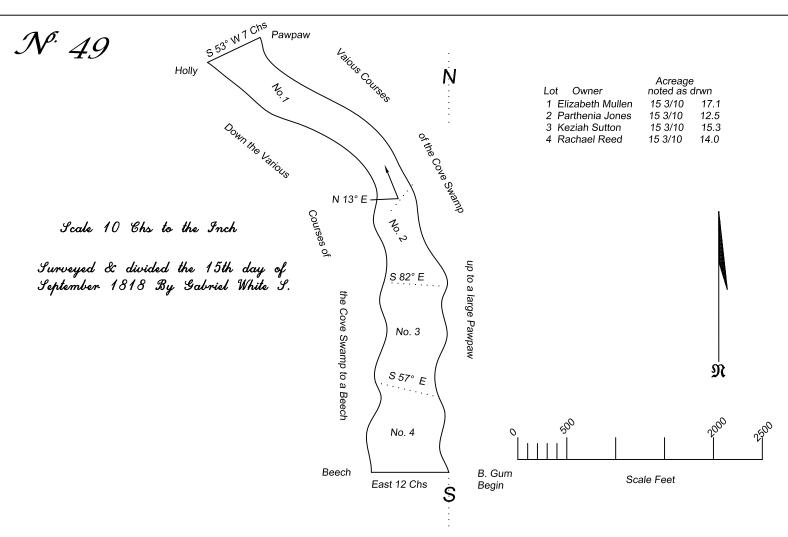
Pursuant to an Order of Court hereunto annexed we the subscribers after being Qualified agreeable to Law have divided the Land of Tulle Layden dec^d among his legal representatives as above described ~ Given under our hands & seals the 18th day of November 1818~

Will Reed (seal) Edmond Blount (seal) James Mullen (seal)

Perq^s County Court } This division of Land was returned I open Court and ordered to be February Term 1819} Registered.

Test John Wood Clk

Registered the 30th day of April A. D. 1819~ Gab^I White Reg^r



Perq^s County Court} Richard Leigh, Benjamin Mullen John Miller & Elsberry Turner with Gabriel Aug. Term 1818 } White Surveyor was appointed to divided the lands called Cove Swamp Lands belonging to the Estate of Francis Newby Esq^r dec^d among his legal representatives agreeable to Will or other wise as the heirs may desire & make report next term Test John Wood clk.

Pursuant to an Order of Court hereunto annexed the Subscribers(being duly Qualified have divide the Cove Swamp agreeable to the Will of Francis Newby as presented in the foregoing map. Given under our hands and Seals this 15th day of September 1818

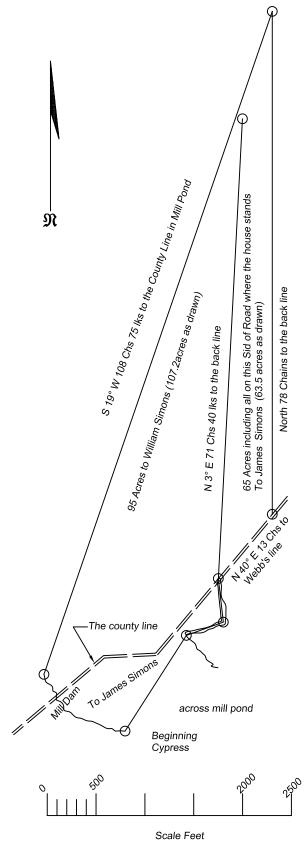
John Miller (Seal) Elsberry Turner (Seal) R. Leigh (Seal)

Perq^s County Court } This division of Land was returned in open Court & ordered to be February Term 1819 } Registered.

Test John Wood clk.

Registered the 30th day of April A.D. 1819

Test Gabr^I Wood Reg^r



Perq^s County Court } Thomas Long, John Nixon Esq^r Eley November Term 1818 } Brinkley, Charles Hall & Abner Dail was appointed to divide the Lands belonging to the Estate of William Simons dec^d amongst his legal representatives agreeable to Law & to make report of their proceeding to Next Term Test John Wood clk.

This Plat represents one hundred & sixty acres of Land belonging to the heirs of William Simon dec^d lying in Perquimans County bounded as laid down in the within Plat. Surveyed the 30th of December AD 1818. By Tho^s Long S.

Laid down by a Scale of 10 chains to the Inch ~

Wherry Siterson Chs Bearers William Wison }

Perq^s County

Pursuant to the annexed order we the Subscribers have met & after being duly qualified have proceeded to lay off & divide the Lands of William Simons dec^d among his legal representatives in the form above delineated. Say to James Simons Sixty five Acres including the buildings & all the land Lands that side of the main Road , thence N 3° E to the back line.~ To William H Simon ninety five acres lying on the other side of said Road divided by the Mill Dam & Main Road up to the head of a branch Barbers gate thence

N 3° E to the back line as above represented. Given under our hands & seal this 30^{th} day of Dec A. D. 1818~

Registered the 23rd day of July A.D 1819
Test Gabr^I White Reg^r

Tho^s Long (seal) Ely Brinkley (seal) Abner Dail (seal) John Nixon (seal Cha^s Hall (seal)