

State of N^{o.} Carolina } February Term A.D 1813 William Long, William Standen

Perq^s County Court } & William Creacy with the County Surveyor was then and there appointed to divide the Land of Mary Webb dec^d agreeable to the last Will & Testament of the said dec^d & make report of their proceeding s to next Term.

Test John Wood Clk.

Perquimans County} Pursuant to the Order of Court hereunto annexed we the subscribers after viewing the Land which belonged to Mary Webb dec^d have agreed that the same be divided agreeable to her last Will & Testament in manner as above represented that is to say

To Zachariah Webb	N°. 1 7 3/10 Acres	To William Webb	Nº. 2 7 3/10 Acres
To John Webb	N ^{o.} 3 7 3/10 Acres	To Moses Webb	N°. 5 7 3/10 Acres
To Hanna Webb	N ^{o.} 4 7 3/10 Acres	To Mary Phelps	N°. 8 7 3/10 Acres
To Martha Phelps	N ^{o.} 7 7 3/10 Acres	To Mary Phelps Jr	N°. 6 7 3/10 Acres
To Elizabeth Phelps	N°. 9 7 3/10 Acres	Amounting in the w	hole to 65 7/10 Acres

Witness our hands this 7th cay of may 1813

Survey by Levi Munden
For
Survey by Levi Munden
For
Survey by Levi Munden
For
Survey by Levi Munden
Joseph Barrow
William Williams

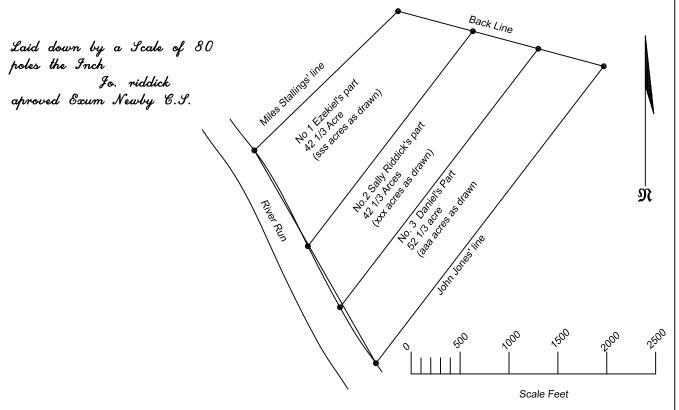
Perq^s County Court } This Division was Read in Open Court and ordered to be Registered. May Term 1813 }

Test John Wood Clk

Registered the 31st day of October A.D. 1815

Test Gab^I White Register.

 \mathcal{N}^{0} 32



Perq^s County Court } William Riddick John White, Thomas Twine,, & Jesse May Term A.D. 1814 } Stallings or any four of them with the County Surveyor was appointed to divide the Lands belonging to the Estate of Joel Hollowell dec^d & make report of their proceedings s to next Term. Test John Wood Clk.

In obedience to an order of Court hereunto annexed we the subscribers have proceeded to divide the Lands of Joel Hollowell dec^d among his three children viz: Daniel Hollowell, Sally Riddick wife of Robert Riddick and Ezekiel Hollowell all Children of the Dec^d the Division is represented by the above plan. N° 3 52 1/3 Acres to Daniel Hollwell Beginning on the side of the River Run John Jones' Corner thence with his line N 37 ½° E 53 ch^s to said corner thence with the Back line N 75° W 42 poles then S 37 ½° W to the River Run down the run to the first station. N° 2 43 1/3 acres to Sally Riddick wife of Robert Riddick Beginning on the side of the River Run Daniel Hollowell's corner tree as by the above plan thence with his line N 37 ½° E 50½ chains to the back line thence with back line N 75° W 40 poles then S 37 ½° W to the River Run down the run to the first station with the privilege of moving the Kitchen home off of Ezekiel's part. N° 1 42 1/3 Acres to Ezekiel Hollowell except the Kitchen house which may be moved on N° 2 Beginning on the side of the River Run Salley Riddick's Corner thence with her line N 37 ½° E 42 ch^s to the back line thence with the back line N 75° W 48 poles to Miles Stallings' line thence with his line to the River Run then down the River to the first point station all which is submitted to the worshipped Court.

Willis Riddick John White Thomas Twine

State of No, Carolina

} May Term A.D. 1815

Perq^s County Court

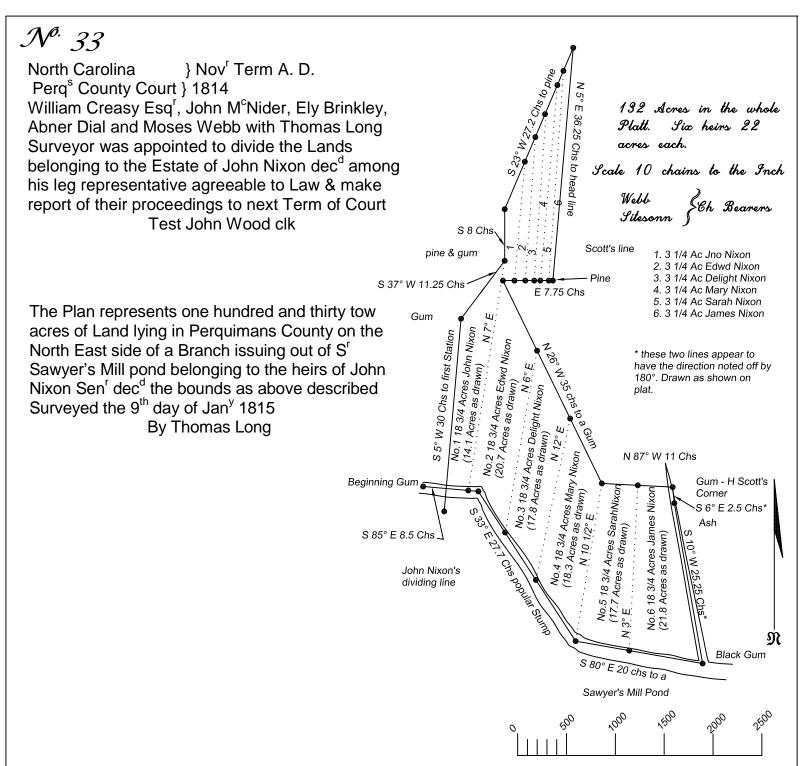
} This division of Land was returned in open court and ordered to be

Registered.

Test John Wood Clk

Registered the 1st day of November A. D. 1815

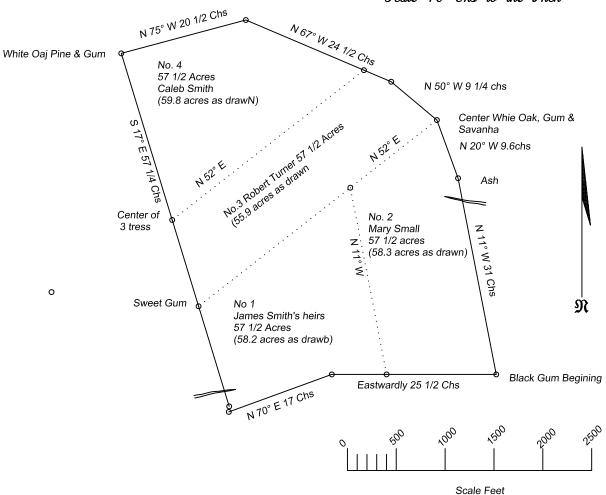
Test Gab^l White Reg^r



Perq^s County In obedience to an order of Court hereunto annexed we the subscribers after being duly Qualified have proceeded to divide the Land of John Nixon dec^d among his legal representatives as above Stated. That is to say N° 1 to John Nixon Lott N° 2 to Edward Nixon Lott N° 3 to Delight Nixon Lott N° 4 to Mary Nixon Lott N° 5 to Sarah Nixon Lott N° 6 to James Nixon also the Pocoson Land in the above plat divided as above numbered which we submit to the Court given under our hands and seals this 4th day of January 1815

State of N^{o.} Carolina} May Term A.D. 1815 This Perq^s County Court } Division of Land was returned Open Court & ordered to be Registered Test John Wood clk W. Creacy (Seal) Eley Brinkley (Seal) John M^cNider (Seal) Abner Dial (Seal) Moses Webb (Seal)

Registered Nov^r 2nd A.D. 1815 Test Gab^l White Reg^r



State of N⁰. Carolina } August Term A.D. 1815 Gabriel White & William Blount Esq^r Joseph Perq^s County Court } Barrow Theophilous White & William Williams was appointed to Divide the Land belong to the heirs of John Smith Dec^d amongst his legal representatives agreeable to Law and make report thereof Next Term

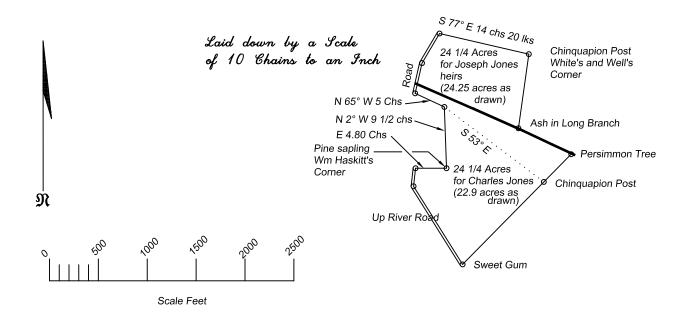
Test John Wood Clk

Pursuant to an Order of Court hereunto annexed with subscribers (after being duly Qualified agreeable to Law) have met on the premises & divided the Land belonging to the Estate of John Smith sen^r dec^d among his legal representatives as above represented, the said Land lying in Perquimans County on the head of Minzes Creek and some to the water of Gig Creek. Given under our hands and Seals the 30th day of Sep^r A.D. 1815 Surveyed by Gab^l White 29th &30th Sep^r 1815 Gab^l White (Seal) Will Blount, William Williams (Seal) Theophilous White (Seal)

State of N^{o.} Carolina} Nov^r Term A.D. 1815 This Division of Land was returned in Open Court & Perq^s County Court } Ordered to be Registered.

Test John Wood Clk

Registered the 18th day of January A. D. 1816 Gab^{le} White Register.



North Carolina } Nov^r Term A. D. 1814 Gabriel White Esq^r Joseph Albertson Benjamin Perq^s County Court } Albertson & Joseph Cox was appointed to divide the Lands of Joseph Jones Dec^d among his legal representatives agreeable to Law 7 Make report to Next Term.

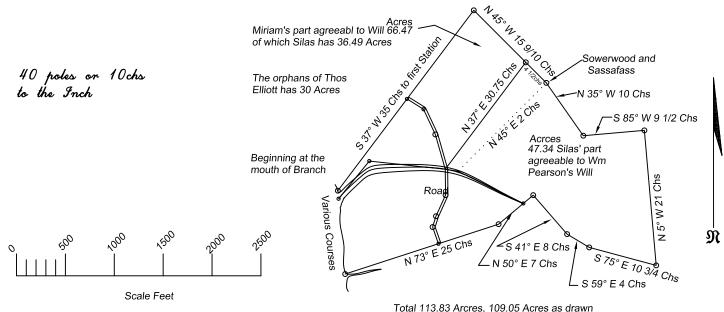
Test John Wood Clk

The above plan represents forty eight Acres & a half of Land lying on the North & South sides of Long Branch of Sutton's creek in Perquimans County belonging to the Estate of Joseph Jones Jun dec which Pursuant to the annexed Order of Court we the Subscribers have proceed to divide the above Lands agreeable to the Will of Said dec as is described in the above plan Given under our hands the of the 12 M° (December) 1814 Surveyed by Benj Albertson Joseph Cox Joseph X Albertson

State of N^{o.} Carolina} May Term A.D. 1815 This Division of Land was returned in open Court & Perq^s County Court } ordered to be Registered.

Test John Wood Clk.

Registered the 18th Day of January A.D. 1816 Gabr^I White Register Nº. 36



erquimans County } Josiah Elliott, John Bogue Jonah Jordan and Thomas White Court May Term A.S. 1814 } with Exum Newby Surveyor was appointed to Divide the Lands of Miriam Pearson a minor dec^d amongst her legal Representatives agreeable to Law and make report to next Court.

Test John Wood clk

Acres

This Plate represents 113.83 Land lying in Perquimans County at the N.E. side of Perq^s River Beginning at the mouth of a Branch near Josiah Jordan's line & running the various course as per Plate, belonging to the heirs of William Pearson dec^d divided agreeable to Will between Miriam & Silas & after Miriam's part Subdivided between Silas and the orphan of Thomas Elliott dec^d Surveyed this 15th day of 6th month 1814 agreeable to an order of Court dated may Term 1814 By Exum Newby Surveyor

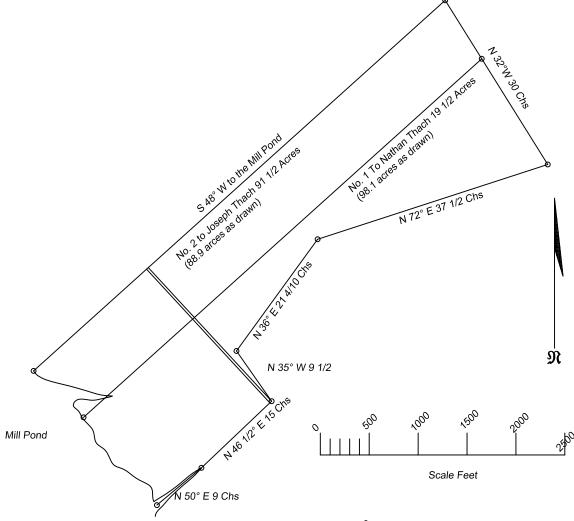
In obedience to an Order of Court hereunto annexed we the Subscribers with Exum Newby Surveyor have proceeded to divide the Lands of Miriam Pearson a minor dec^d as represented in the above Platt. Given under our hands this 18th of the 1st Month 1816

Jonah Elliott Josiah Jordan Thomas White

State of N^{o.} Carolina} February Term 1816 This Division of Land was returned in open Court & Perq^s County Court } ordered to be Registered.

Test John Wood Clk

Registered 6th day of May A.D. 1816 Test Gab^l White N 37



North Carolina } November Term 1815 Eley Brinkley, John M^cNider, Abner Dial, William Perq^s County Court } Bratton & Thomas Bains or any four of them with a Surveyor was appointed to Divide the Land belonging to the Estate of Thomas and Charles Thach dec^d amongst their legal Representatives agreeable to Law & make repot to Next Term

Test John Wood Clk

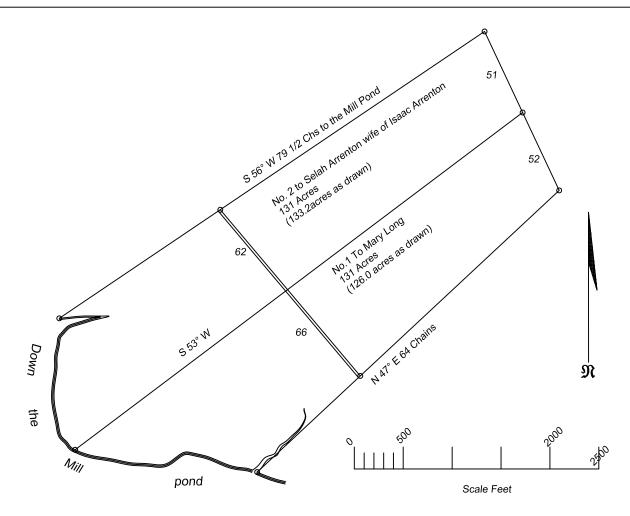
The above Plot Represents 183 Acres of Land the Property of the late Thomas & Charles Thach dec^d agreeable to a Survey made & Plotted by Hosea Smith 7th Dec^r 1809 it being Referred to by mutual consent by Nathan Thach dec^d between whom it is Equally Divided as the above Represents , Ninety on & a half acres each . Plotted and Divided the 18th January 1816 By James Bains S^r

In obedience to the above annexed order of Court to us directed we have met on the Premises and proceed to Divide the Lands formerly descended from Joseph Thach dec^d to his two Sons Thomas & Charles Thach who has died under age & Intestate leaving Nathan Thach their Brother & Nath^l Thach's son Joseph Thach they being the only heirs at Law we therefore proceed to divide the above mentioned Lands of the said Thomas & Charles Thach equally between Nathan Thach & Joseph son of Nath^l Thach dec^d as the Plott hereunto annexed will more fully and at large appear. All of which we cheerfully submit to the worshipful Court . given under our hands the 18th Jany 1816 Eley Brinkley, John M^cNider , Wm Bratton Thomas Baines

State of N^{o.} Carolina} February Term 1816 This Division of Land was returned in open Court & Perq^s County Court } ordered to be Registered.

Test John Wood Clk

Registered 6th day of May A.D. 1816 Test Gab^I White Nº. 38



State of N^{o.} Carolina} November Term A.D. 1815. John M^cNider Nathan Thach, Isaac White Perq^s County Court } Jesse Standen and Thomas Wyatt or any four of them, with James Baines Surveyor was appointed to Divide the Land of William Long dec^d among his legal Representatives agreeable to Law and make report to next Term

Test John Wood clk

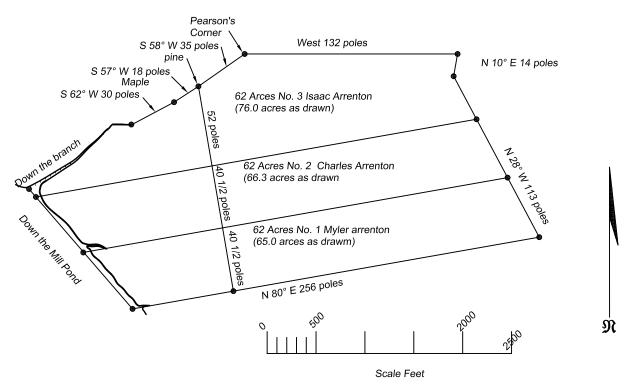
This plot represents Two hundred and Sixty two acres of Land as laid down by Plot made by Levi Munden Surveyor and divided as above running a Dividing line though the said Land S 53° W Lott 121 acres to each heir done by order of Court this 6th December 1815

James Baines S^r

In Obedience to an order of Court , We the Subscriber have met on the Land of William Long $\det^d \&$ agreeable to Law have divided his Land as follows (viz) to Seliah Arrenton wife of Isaac Arrenton the North Division . No two agreeable to the marked line running S 53° W containing one hundred and thirty one Acres each all which are fully and at large appear , Given under our hands & seals the 5ht Dec. 1815

State of N^{o.} Carolina} Feby . 1816 This Division of Land | Perq^s County Court } was returned in open court and | Ordered to Registered Test John Wood clk. |

Registered the 6th day of May A.D. 1816 Test Gab^I White Register John M^cNider (seal) Isaac White (seal) Tho^s S. Wyatt (seal) Jesse Standen (seal)



State of N^{o.} Carolina} November Term A.D. 1815. John M^cNider Nathan Thach, Isaac White Perq^s County Court } Jesse Standen and Thomas Wyatt or any four of them, with James Baines Surveyor was appointed to Divide the Land of William Arrenton J^r dec^d among his legal Representatives agreeable to Law and make report to next Term

Test John Wood clk

The above platt represents 186 Acres of Land surveyed & plotted for the heirs of William Arrenton Jun^r dec^d for the legal heirs as above divided & laid Down this 4th day of December 1815 By James Baines S^r

Delight Nixon } Chain Bearers

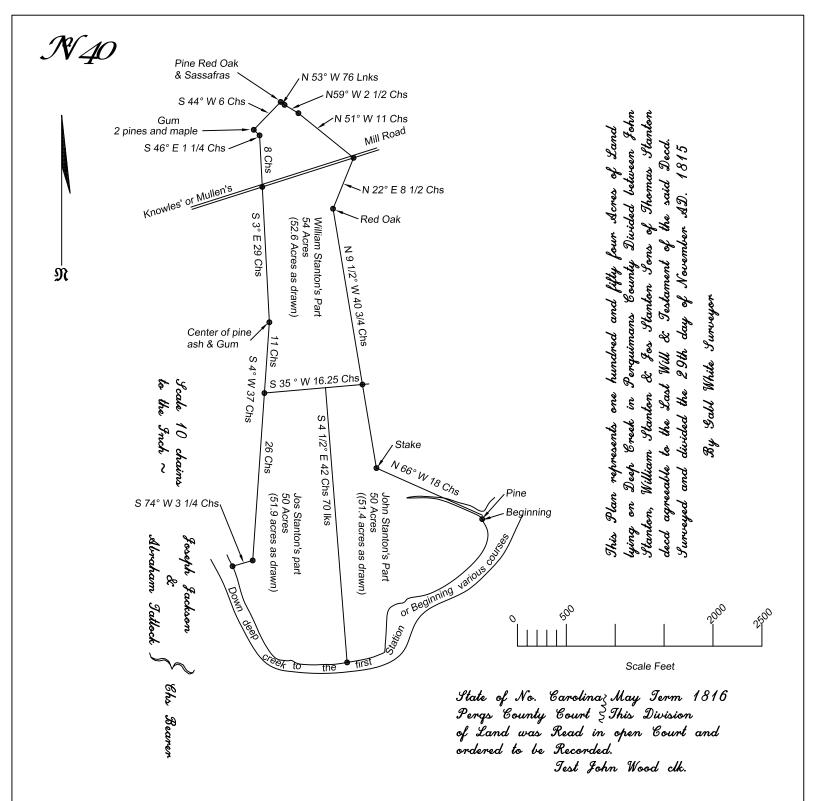
Griffin Brinkley }

In Obedience to an order of Court we the Subscribers have met on the Land of William Arrinton dec^d & agreeable to his last Will & Testament have divide his Land as follows (viz:) to your Petitioner Isaac Arrenton Lott N^{o.} 3 as the Plan herein annexed will show, to Myles Arrington the N^{o.} 1 to Charles Arrenton N^{o.} all of which have sixty two Acres each, also to Myles Arrenton fifty acres of Pocoson Land conveyed to his father by Tho^s Creacy by Deed & by his Grandfather by will all of which we submit to your Worships. Given under our hands and Seals this 4th Dec^r 1815.

State of N^{o.} Carolina} February Term 1816 | Perq^s County Court } This Division of Land was returned in | open court and Ordered to Registered Test John Wood clk.

John M^cNider (seal) Isaac White (seal) Tho^s S. Wyatt (seal) Jesse Standen (seal)

Registered the 6th day of May A.D. 1816 Test Gab^I White Register



Registered the 17th Day of July A.D. 1816 Gabrl White Register