

 $\mathcal{N}^{.}$ 1a

Perquimans

}

County } In obedience to an Order of Court a Certificate is hereunto attached after viewing the premises & having thereof before us do agree that he same be divided amongst the Daughters of Frances Newby Esq. Decd agreeable to this Court.

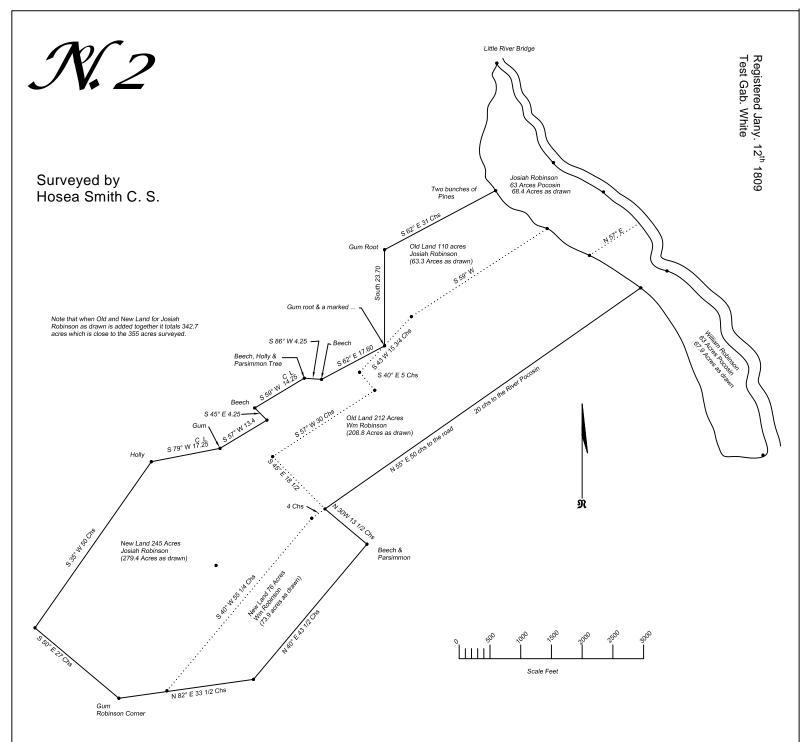
In the land on the River In the Do in the Body	Acres 320 } 34 } 354 Acre for Keziah Sutton
In the land on the River	355 }
In the Do in the Body	34 } 389 Acre for Parthenia Jones
In the land on the River	355 }
In the Do in the Body	34 } 389 Acre for Rachel Newby

In each Plat containing in all 354 Acres for Elizabeth Newby

Witness whereof we the Commissioners have herein sat our hands this of February 1808

James Whedbee Joseph Moore James Simmons

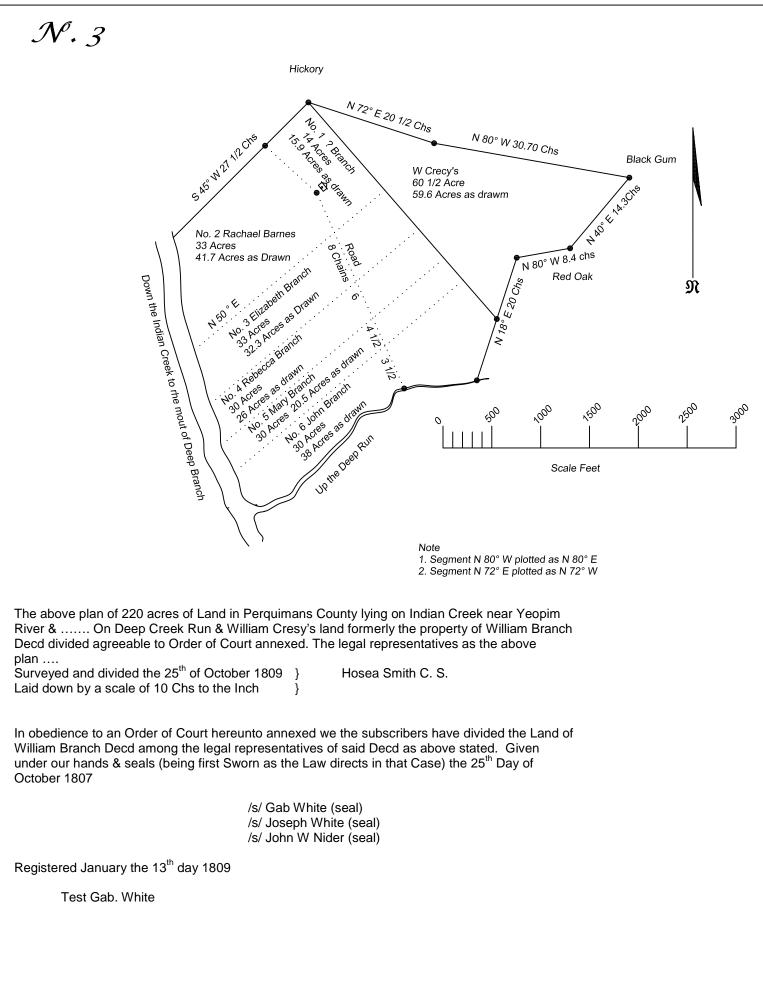
Registered Jany. 12th 1809



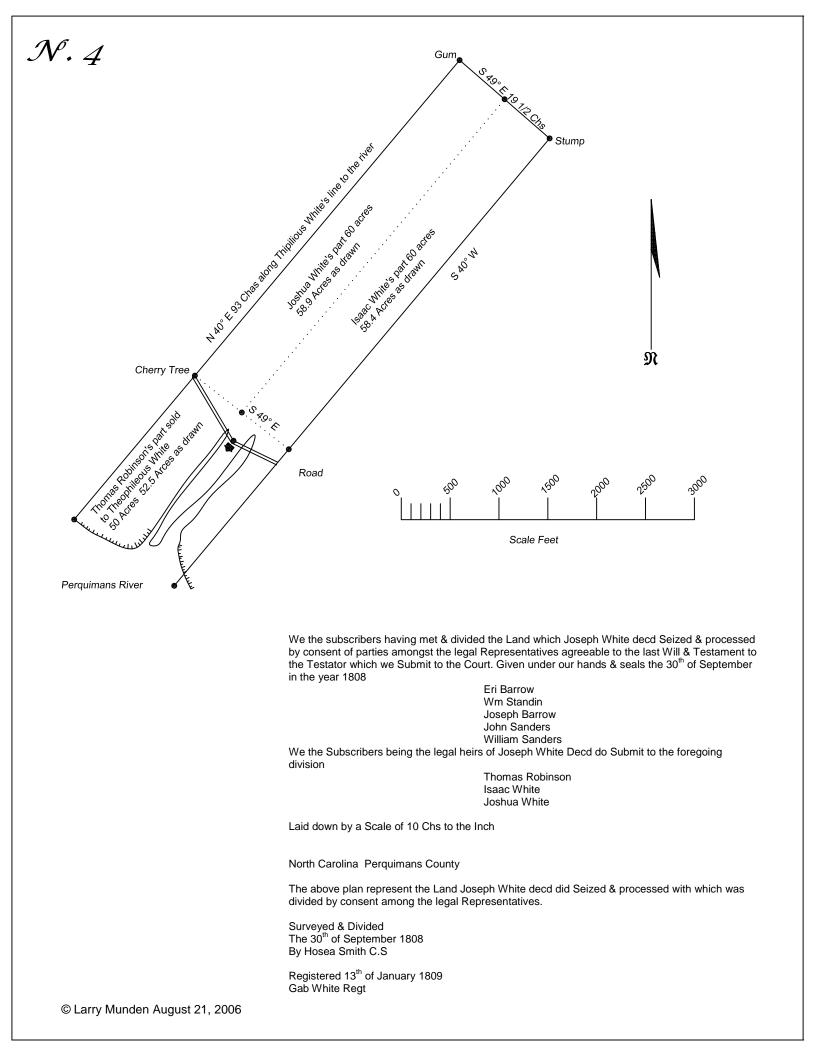
Perquimans § In obedience to an Order of Court a certificate of which is herein annexed we the County § commissioners appointed to divide the land belonging to the Estate of William & Josiah Robinson Dec^d having met & after (viewing) the premises do agree that the old dividing line through the said lands remains the boundary between their parts as it appears the sd William & Josiah Robinson had mutually agreed to establish the same. The above plat is a representation of the land so divided also of the River Pocasin

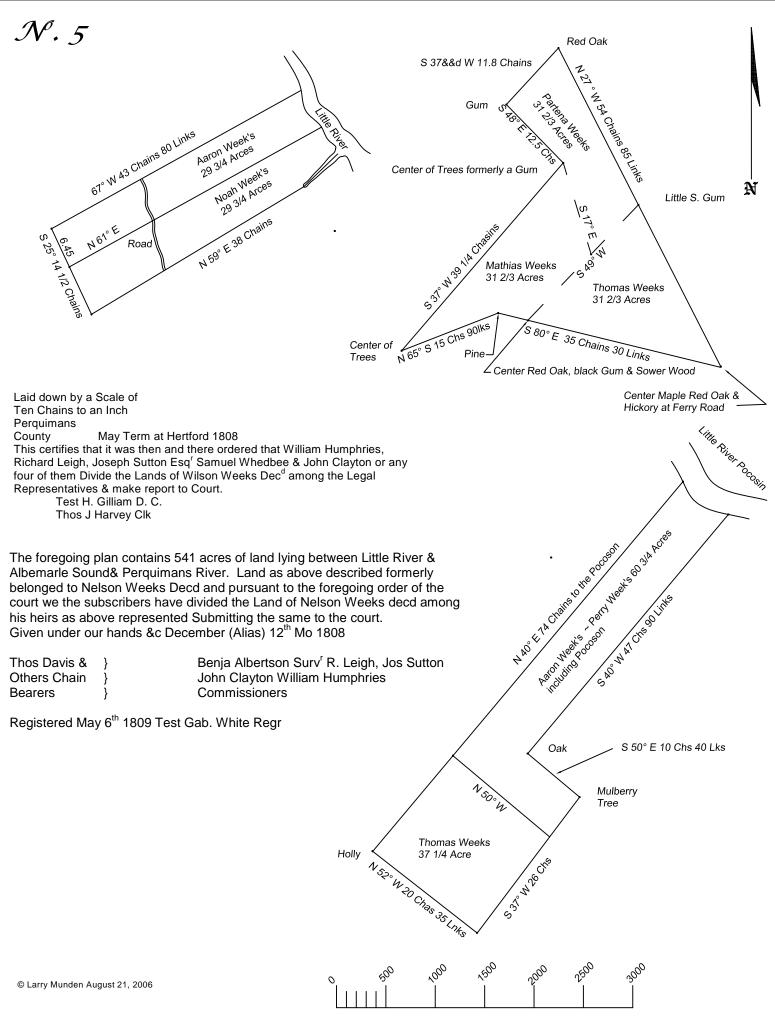
Witness our hands 9th of the 2nd month 1808

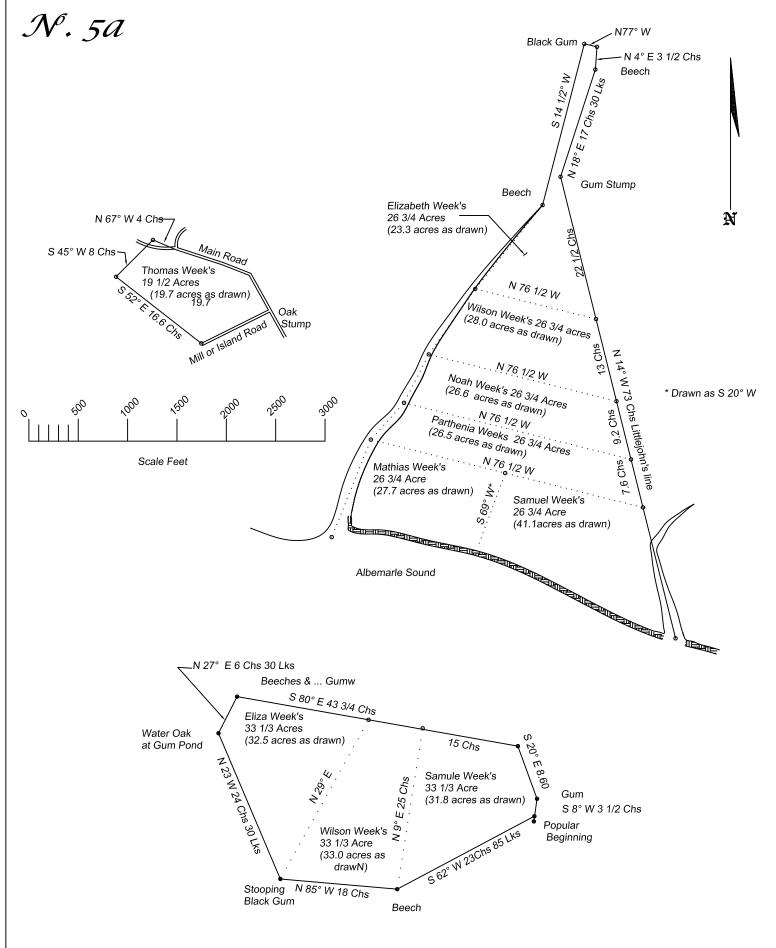
G White Josiah Buden Levi Munden Joseph Moore Zachariah Nixon

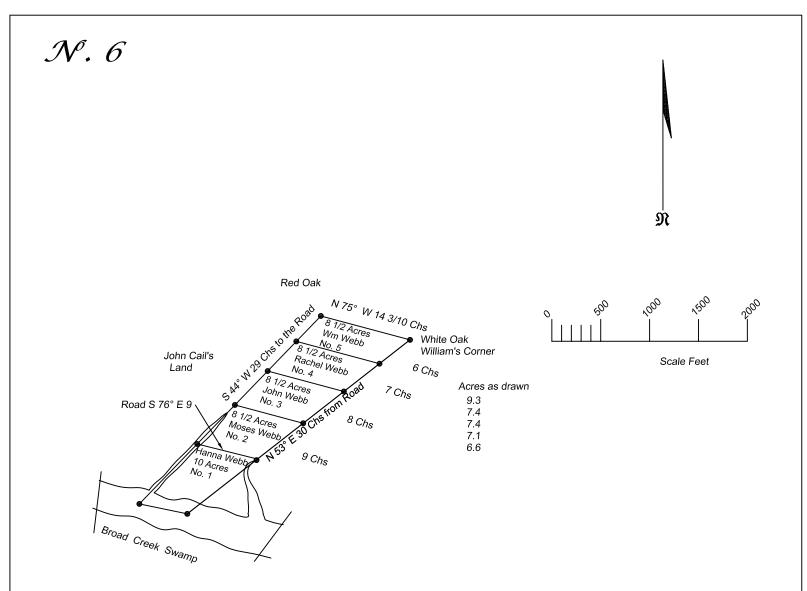


© Larry Munden August 21, 2006









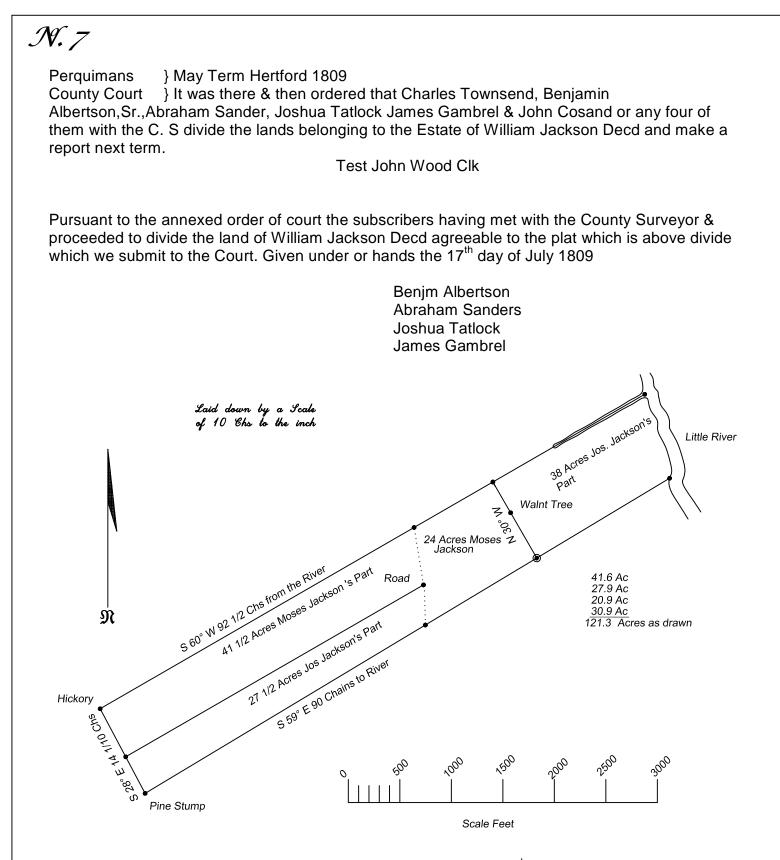
Perquimans County Court } Ordered that Eley Brinkley, William Williams, Jeremiah Sutton, August Term 1809 } John Smith & Abner Dail or any four of them with the County Surveyor Divide the Lands belonging to the Estate of John Webb Dec^d amongst the legal Representatives agreeable to Law & make Report to Next Term. Test John Wood Clk

In Obedience to an order of Court hereunto annexed with the Subscribers having met on the Premises with the County Surveyor & divided the Land Of John Webb Dec^d amongst the legal representatives agreeable to the Survey made thereon which is submit to the Court. Given under our hands Sep^t 30th 1809.

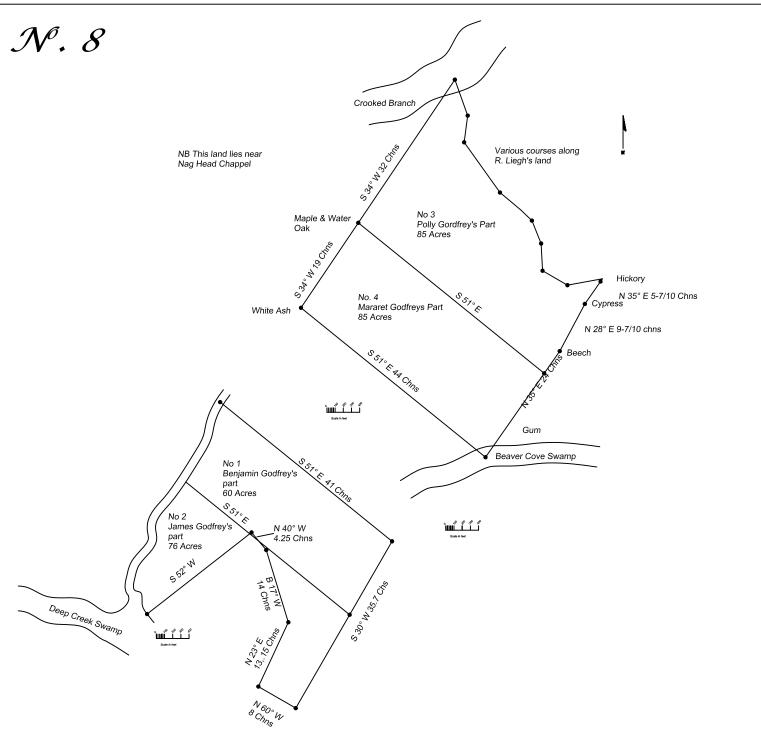
Eley Brinkley (Seal) Wm Williams (Seal) Jeremiah Sutton (Seal) John Smith (Seal)

The above plan of forty three acres of Land lying on Yeopim or the head of Broad Creek making out of Yeopim River in Perquimans County it being the land John Webb Dec^d did seize and possessed divided among the legal Representative agreeable to an Order of Court as the above Represents. By Hosea Smith CS Sep^t 30th 1809

Register Jan^y 5th 1810 Test Gab White Regr



The above Diagram represents Land that William Jackson dec^d Seized & Possessed and by order of Court was divided between the Legal representatives agreeable to the Will of the said decd. Land lying on the West Side of Little River in Perquimans County Containing by estimation one hundred and thirty one acres, binding the land of Albright & others Surveyed & divided the 17th July 1809



Perquimans County Court

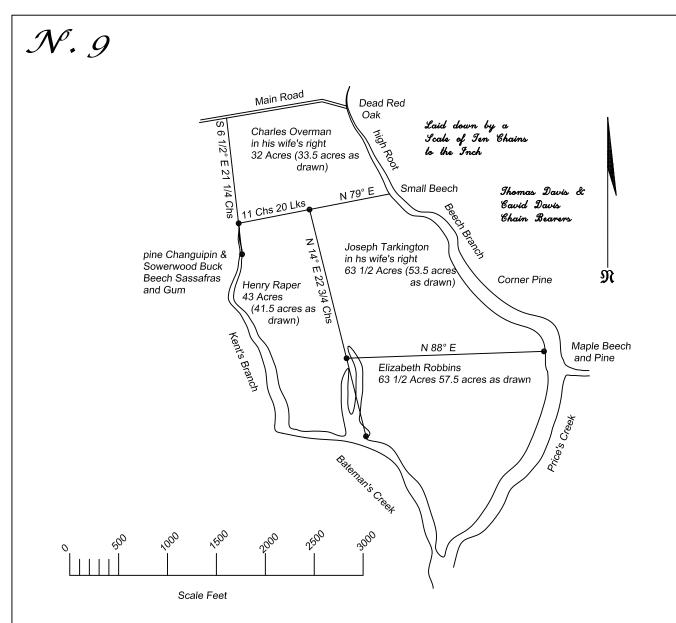
August Term 1809

It was thin & there ordered that James Whedbee Esq^r, Lemuel Whedbee, Richard Leigh, James Leigh, & John Sutton or any of them with the County Surveyor divide the lands belonging to the children of Mary Godfrey late Wife of Tulle Godfrey and make a report to the next Term

In obedience to an order of Count hereunto annexed we the subscribers with the County Surveyor have divided the land belong to the children of Tulle Godfrey and Mary Godfrey The heirs Benjⁿ, Polly, Nancy & Margaret Godfrey agreeable to the plats and survey which we submit to the court given under our hand and seal 30th January 1810

Richard Leigh (seal) James Leigh (seal) John Sutton (seal) James Whedbee (seal)

Registered the 6th day of July 1810 Gabriel White Reg^r © Larry Munden September 1, 2006



Perquimans County Court

November Term A. D. 1809

Ordered that Benjamin Albertson Surveyor with Richard Leigh, Lemuel Whedbee, Joseph Barclift & William Humphries Divide the Lands of John Raper Decd amongst the legal Representatives agreeable to Law & make report of their proceeding s to next Term.

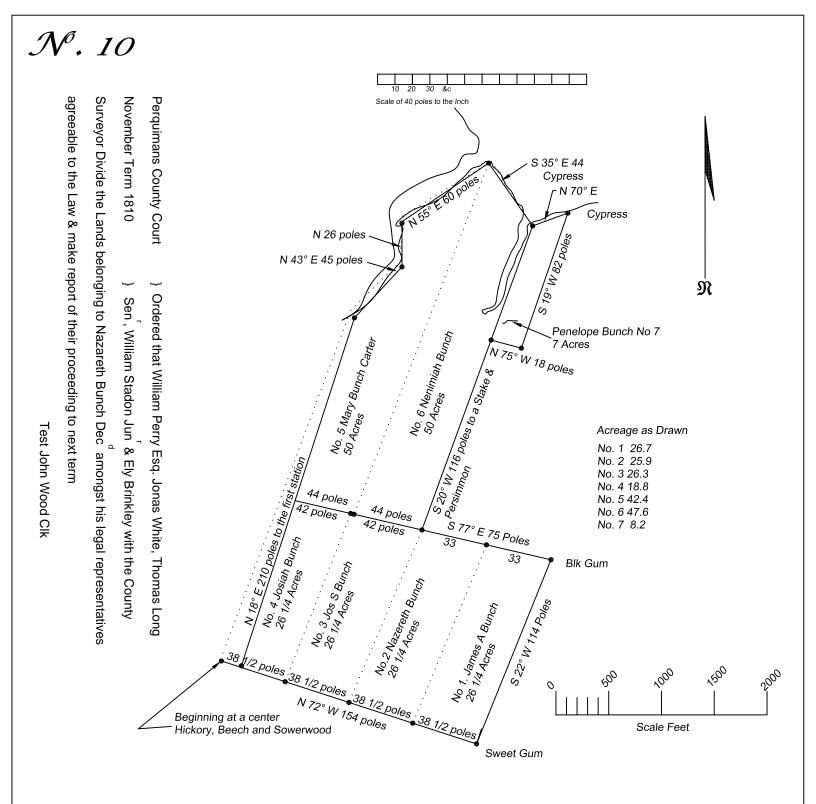
Test John Wood Clk

The above plan represents two hundred and two acres of land formerly belonging to John Raper Decd (lying on the Waters of Muddy Creek in Perquimans County) which we the Subscribers pursuant to the annexed order of Court have proceeded to divided among the lawful heirs as above described. December the 19th 1809

Surveyed by Benjn Albertson Richard Leigh Joseph Barclift Wm Humphries

Registered the 6th day of July 1811 Gab. White Reg.

© Larry Munden August 21, 2006



We the Subscribers have met agreeable to the order of Court and agree that the Division of Land should take place as per Plate annexed January 30th 1811 James White W C Standon, Ely Brinkley

This Plat represents two hundred and twelve acres of Land belonging to the heirs of Nazareth Bunch Decd Surveyed and divided January the 30th 1811

John Carl	}
&	} Ch Bearers
Zachariah Webb	}

By Exum Newby Jr. P.C.S